













Seoul The Five Royal Palaces of Seoul The five palaces of Seoul are royal palaces of the Joseon Dynasty and symbols of Korea's culture and history. Each palace has its unique charms: Gyeongbokgung Palace, the roya residence; Changdeokgung Palace, a UNESCO World Heritage Site inscribed in 1997 with remarkable beauty: Deoksugung Palace, a combination of Korean aesthetics and Western architecture: Changgyeonggung Palace, now restored from the damages caused by Japanese occupation; and Gyeonghuigung Palace, humble and simple. Gyeongbokgung Palace ♥161 Sajik-ro, Jongno-gu, Seoul ♥+82-2-3700-3900 angdeokgung Palace ♥99 Yulgok-ro, Jongno-gu, Seoul ♥+82-2-3688-2300 Deoksugung Palace ♥99 Sejong-daero, Jung-gu, Seoul ♦+82-2-771-9955

This interactive park is the first of its kind and has become a representative forest-

and tulips bloom and in summer, the ground fountain and water playground opens

for everyone to enjoy. Visitors can also participate in various eco experiences at the

Seoul Sky & Lotte World

utterfly Garden. Deer Habitat, and Insect Garden. The Mirror Pond, Land of Giants.

Perched from the 117th to the 123rd floors of Lotte World Tower, the tallest building in

Korea and the fifth tallest globally, Seoul Sky offers a 360-degree panoramic view of

Seoul from 500 meters above ground. The Sky Deck, a 478-meter-high observatory

is registered in the Guinness World Records as the world's highest glass-floored

observatory. Lotte World is a cultural attraction consisting of Lotte World Adventure

The street in front of Cheongwadae (the Blue House) leads to Cheongwadae Sarangchae.

a fountain, Mugunghwa (Rose of Sharon) Hill, Yeonmugwan Hall, Daegogak Pavilion and

here while appreciating the beautiful flower beds under the shade of the trees. Seochon

Village refers to a village sitting to the west of Gyeongbokgung Palace. Old and new shops

The Street in Front of Cheongwadae ♥Gungjeong-dong, Jongno-gu, Seoul ♥+82-2-120

Asia Culture Center is an international cultural and artistic center for the creation.

exhibition, performance, and distribution of content. It also is a place for cultural exchanges and has served as an integrated platform where participants from across

the world can freely share ideas. Visitors will find the ACC Archive & Research, ACC

Creation, ACC Theater, ACC Children, and ACC Culture Exchange, as well as spaces for citizens such as Haneul Mada

Outdoor Park, Asia Plaza, and the rooftop garden. 💛 38 Munhwajeondang-ro, Dong-gu, Gwangju 🗘 +82-1899-5566

giu 5.18 Memorial Park

152 Naebang-ro, Seo-gu, Gwangju 😂+82-62-613-7911

im History & Culture Village Yangnim-dong was the first in Gwangju to open up to modern western culture about 100 years ago, In the village visitors will find the Hause of Miss.

house; the Jo Ahra Memorial Hall built to commemorate the mother of democratization;

Hall, in honor of the martyred missionaries; and Jeongyulseong-ro Road to remember Korean

Avison Memorial Center to honor Avison, who led a rural movement in Korea; Owen Memorial

composer Jeong Yul-seong.

○Yangnim-dong, Nam-gu, Gwangju
○+82-62-607-2321

Called "Geumgangsan Mountain of Honam," this is Jeongeup's representative mountain

as one of the 5 mountains of Honam region with breathtaking fall colors. Notable sites

include Ryennonyennam Hermitage, a site where Chusa Kim Jenno-hui is said to have

meditated in; Uhwajeong Pavilion, a legendary pavilion that is said to have flown away with

wings; Yonggul Cave, a place of refuge for the Joseon wangjo sillok (Annals of the Joseon Punachy) and the portrait of Vinc Table 10

Jeonbuk Jeonju Hanok Village

Gwangju Mudeungsan National Park

Jeonbuk Naejangsan National Park

Jeonbuk Maisan Provincial Park

Jeonbuk Gogunsan Islands

years ago. In the village visitors will find the House of Missionary Wilson; an old noble family

nd *hanok* buildings (traditional Korean houses) sit together in harmony.

Seochon Village Q45 Pirundae-ro, Jongno-gu, Seoul 🗘+82-2-2148-1114

Gwangju Asia Culture Center

gbingwan Hall. Thick trees on both sides surround the road, so one can take a walk

Seoul Ikseon-dong

(indoor theme park), Magic Island (outdoor theme park), a shopping mall, and more.

Seoul Sky ♥300 Olympic-ro, Songpa-gu, Seoul ♥+82-1661-2000

Lotte World ♥240 Olympic-ro, Songpa-gu, Seoul ♥ +82-1661-2000

Seoul N Seoul Tower

structured park made in collaboration with its citizens. In spring, the cherry blossoms

Seoul Hongik University (Hongdae) Street

and ginkgo tree forest are the perfect spots for beautiful photos. There are also various cultural and experien

events as well as picnics at the main grass field. **Q273 Ttukseom-ro, Seongdong-gu, Seoul \$\infty\$+82-2-460-2905**

events, and the powerful energy of youthful freedom draw numerous youths to the area,

especially on weekends.

9160 Yanghwa-ro, Mapo-gu, Seoul +82-2-3153-8650

Beoul Dongdaemun Design Plaza (DDP)

This cultural space and design platform is a hub of exhibitions, fashion shows,

ga-sized roof are a triumph of 3D asymmetrical architecture. This design

which symbolizes Dongdaemun area in the state of flux, was designed by the

British Iraqi architect Zaha Hadid. The area includes Dongdaemun Market and

other interesting sights.
Q281 Eulji-ro, Jung-gu, Seoul +82-2-2153-0000

This broadcast and observation tower was opened to the public as Seoul Tower in 1980.

Standing at 236.7 meters upon the 243-meter-high Namsan Mountain makes this tower 479.7

meters above sea level in total. The observation deck at the top offers a 360-degree view of

Seoul and dining services. Seoul Tower Plaza refers to B1 to P4, while N Seoul Tower refers to

he observatory and transmission tower. It was designated as a Seoul Future Heritage in 2018.

This urban *hanok* village was created in 1920s and 1930s as a common neonle

residential complex. Unlike the *hanok* villages of Bukchon or Seochon, the houses

re tend to be smaller and humbler. Today's Ikseon-dong is a quirky collection

of cafes, restaurants, and shops, mostly with retro aesthetics, and its popularity

5-18 Memorial Park was created to remember the lessons learned from the May

Democratization Movement. The park spans 205,000 square meters and is located

n the Sangmudae site, which was given for free as a compensation to Gwangju citizens.

n particular, the 5·18 Memorial Culture Center serves as the human rights center and

a venue where people can learn about the spirit of the democratization movement.

deungsan National Park was designated as the 21st national park in March, 2013

t encompasses Gwangju as well as Hwasun-gun and Damyang-gun in Jeollanam-do.

he highest neak at 1.187 meters is Chennwanghong Peak. The Columnar Joints

s covered with azaleas, including royal azaleas, in spring, field touch-me-not and

hydrangeas in summer autumn leaves and silver grasses in fall and snow in winter

Jeonju Hanok Village in Pungnam-dong, Jeonju is the largest *hanok* (traditional Korean

use) village in Korea with 700 houses. It holds significance in modern housing culture,

nokdae Historic Site, and a local Confucian school, can be found here along with 20 other

ultural facilities. Visitors can rent a *hanbok* (traditional Korean clothing) or experience a

eonbuk Gochang Dolmens & Ungok Ramsar Wetland Village

Home to megalithic culture, Gochang has 1,665 dolmens. In particular, 447 dolmens are

registered as UNESCO World Heritages and can be found near Ungok Ramsar Wetland

llage. Ungok Ramsar Wetland, which boasts superb natural resources, is close to the

olmen site. Gochang Dolmens & Ungok Ramsar Wetland have been placed on the 2021

rea around Ungok-ri, Asan-myeon, Gochang-gun, Jeollabuk-do 🐫+82-63-564-5582

anok stay in the village. ♥99 Girindae-ro, Jeonju-si, Jeollabuk-do ♦+82-63-282-1330

which started in the 1910s. Important cultural properties, such as Gyeonggijeon Shrine,

5 Dongsangil 7beon-gil, Dong-gu, Gwangju 🗘+82-62-227-1187

Dynasty) and the portrait of King Taejo of Gyeonggijeon Shrine during the Japanese Invasion of Korea in 1592; and the Eunjeogam and Biraeam Hermitages. San231 Naejang-dong, Jeongeup-si, Jeollabuk-do +82-63-538-7875

Maisan Mountain (lit. horse ear mountain) is named after the two peaks of Ammaibong Peak (687.4 meters) and Sumaibong Peak (681.1 meters) forming

collection of nearly 80 stone pagodas formed to the southern side of Ammaibong

Peak. Tansa Temple is one of the "33 of South Korea's most beautiful temples." and is famous for its 2.5 kilometer-loi

cherry blossom tunnel in April. ♥Areas around Jinan-eup, Maryeong-myeon in Jinan-gun, Jeollabuk-do ♦+82-63-430-2503

a shape of a pair of horse ears. It is most famous for the tafoni formations, and a

Gogunsan Islands are a natural marine park consisting of 63 islands, including 47

of Gogunsan-ro Road, making it a major marine tourist destination on the west coast

Gitdaebong Peak on Gwallido Island and crossing the suspension bridge on Bangchuko

♥127 Seonyubuk-gil Okdo-myeon, Gunsan-si, Jeollabuk-do ♥+82-63-465-5186

ninhabited islands. Some of them were connected to the mainland with the opening

Tourists can visit Seonyudo, Jangjado, Munyeodo, and Sinsido Islands on foot. Climbing 🚪

Mudeungsan Mountain (a National Monument) look quite superb. The mountain

ne landscaping here is beautiful, making it an ideal place for citizens to rest.

pread like a wildfire following the newtro revival among the youths.

lkseon-dong, Jongno-gu, Seoul 🗘+82-2-2148-1114

♥105 Namsangongwon-gil, Yongsan-gu, Seoul 🗘+82-2-3455-9277

Seoul The Street in Front of Cheongwadae (the Blue House) & Seochon Village

rences, and events both domestic and international. Its distinct curves and



Incheon Open Port Cultural District &

COFX is a cultural center housing shops film theaters an aquarium a

large bookstore, and a library. Starfield Library in particular is a beloved

ocation for photo ops for its two-story, 13-meter-high bookstores. It is

designed as an open space of communication through books, and it hosts

♥ 513 Yeongdong-daero, Gangnam-gu, Seoul 📞+82-2-6000-0114

The heart of Seoul's youth culture is this eclectic collection of cafes, restaurants, bars, clubs, art markets, galleries, and shops. Its numerous alleys wind through the area, carrying unique themes like clubbing, art, and murals (Picasso Street). Busking, performances,

stores, and museums can also be found. Incheon Chinatown was created by Chinese

immigrants, so their unique history and culture remain here. Songwol-dong Fairy Tale

Village near Chinatown is full of unique buildings exuding a fairytale-like ambiance.

Incheon Chinatown (Songwol-dong Fairy Tale Village) n this district, one can see remnants of the modern architecture and culture brought to cheon when its port opened in the late 19th century. Modern buildings and sculpture: built during this period can be found across the area. Plus, unique cafes, workshops,

Gyeonggi Seoul Land

Gyeonggi Dumulmeori

Seoul Land has gained popularity as a land of adventures and dreams.

Its attractions are organized by themes, such as the World Plaza, Tomorrow Land, Character Town, and Adventure Land. There are about

50 rides, all inspired by Korean animation characters. The amusement

park runs a sled slope and a fishing spot in winter. At night, Seoul Land turns into Luna Park decorated with splendid lights.

Gyeonggi Imjingak Pavilion and Paju DMZ

Imjingak Pavilion symbolizes the tragic history of the Korean War and the

Mangbaedan Altar, Imjingak Pyeonghwa Nuri Park, Imjingak Peace Gondola, Freedom Bridge, the Korean Peninsula Ecological Peace Tourism Information

enter, and the National Memorial for Abductees during the Korean War. Paju

DMZ, which was the venue of the Armistice Agreement and the Inter-Korean

Summit, is also home to the 3rd Tunnel, Dora Observatory, and Panmunjeom.

♥148-53 Imjingak-ro Munsan-eup, Paju-si, Gyeonggi-do Ѷ+82-31-953-4744

lumulmeori is the point of confluence between Bukhangang River from Geumgangsan

ountain, and Namhangang River from Geumdaebong Peak, Gangwon-do Province.

exceptional scenery, from the early morning mist to the old-fashioned yellow hemp

ailboat and a 400-year-old Zelkova tree, documented well by numerous films and TV

shows. It is also famous for its winter scenery and sunset. The nearby Semiwon Garden.

became the 1st Regional Garden designated by Gyeonggi-do in June 2019.

Chosen as one of the 100 Must-Visit Nighttime Tourist Spots in 2020, Jarasum

land is a major ecological tourist spot in Gapyeong. The island is full of things

to enjoy throughout the year. Seodo (West Island) is a mecca for campers,

where Camping et de Caravaning is held. Dongdo (East Island) is the venue for

the Jarasum International Jazz Festival. Namdo (South Island) has a waterside

🗣 22 Daljeon-ri Gapyeong-eup, Gapyeong-gun, Gyeonggi-do 📞 +82-31-580-4630

Gyeonggi Jaeinpokpo Falls Park

Busan Taejongdae Cliffed Coast

Haeundae Beach is one of the most popular beaches in Busan. This wide sandy beach

Meanwhile, Songjeong Beach is known as the mecca for surfing, sought after by surfers looking for calm waves.

Busan BUSAN X the SKY & Busan Green Railway

BUSAN X the SKY O1F, 98-100F, Haeundae LCT The Sharp Landmark Tower, 30 Dalmaii-gil, Haeundae-gu, Busan 😂 +82-51-731-0098

Busan Green Railway 👂 Areas around 13 Dalmaji-gil 62beon-gil, Haeundae-gu, Busan (Mipo Station) – 60 Songjeongjungang-ro

8beon-gil, Haeundae-gu, Busan (Songjeong Station) 🗬+82-51-749-4536

eundae Beach ♥Area around 264 Haeundaehaebyeon-ro, Haeundae-gu, Busan ♦+82-51-749-5700

Songjeong Beach ♥Area around 62 Songjeonghaebyeon-ro, Haeundae-gu, Busan ♦+82-51-749-5800

boasts a beautiful coastline. It is an ideal beach with shallow waters and calm waves.

Various buildings and luxurious hotels nearby create a refined and modern atmosphere.

Gamcheon Culture Village began as a temporary settlement for war refugees

during the Korean War. In 2009, local artists and residents came together to

implement a wildly successful urban regeneration project that transformed

the entire village into a pastel-toned "art museum without a roof." Perceptive

Songdo Beach ♀135-5 Amnam-dong, Seo-gu, Busan ♀+82-51-240-4126

Busan Yongdusan and Jagalchi Special Tourist Zone

This is the main shopping district in the area with traditional markets

such as Jagalchi Market, Gukje Market, and Bupyeong Kkangtong Night

Market. Plus, there are abundant historical and cultural resources at

(2014)," "The Attorney (2013)," and "Decision to Leave (2022)." Vari

cultural performances and events, including a festival on the eye of the

Ynngdusan Park. Yeongdodaegyo Bridge, Bosu Book Alley, and Forty

Stairs. The area is also a filming site for the films "Ode to My Father

annual Busan International Film Festival and the Busan Jagalchi Festival, are held her

Bupyeong-dong, Gwangbok-dong, Nampo-dong (all); Jungang-dong, Donggwang-dong, Daecheong-dong, Bosu-dong in

Busan Gwangalli Beach & SUP Zone

visitors can also note that the village is built into the slope of a mountain, and all

ongdo Yonggung Suspension Bridge ♀620-53 Amnam-dong, Seo-gu, Busan ♀+82-51-240-4087

park where a flower garden festival is held in both spring and summer.

Busan Haeundae Beach & Songjeong Beach

Busan Gamcheon Culture Village

Gyeongsang-do

The two rivers meet to form the Hangang River. It is a beloved tourist site for its

Area around 145 Dumulmeori-gil Yangseo-myeon, Yangpyeong-gun, Gyeonggi-do 🗘+82-31-775-8700

Gyeonggi Heyri Art Valley

ariety of instructions and experience programs on offe

One of the most representative tourist destinations in Yeoncheon is Jaeinpokpo Falls Park

which features a picturesque view created by the Hantangang River. The waterfall stands at

he end of a ravine made of basalt columnar joints and is the most beautiful among the Nine

10 meters long. The contrast between the white foamed water and the light green pool is

quite beautiful. San21 Gomun-ri, Yeoncheon-gun, Gyeonggi-do +82-31-839-2277

Located at the southern tip of Yeongdo Island is one of Busan's most well-known attraction

Centered around a 250 meter-high hill, Taejongdae is home to nearly 120 species of plants

high cliffs and stranger rock formations. Visitors can navigate on foot or opt to take cruise

hips or tourist trains. On clear days, visitors can see Tsushima Island 56 kilometers awa

t was designated as a Scenic Site in November, 2005 and was recognized as a Nationa

opark in December, 2013. • 24 Jeonmang-ro, Yeongdo-gu, Busan +82-51-860-7866

BUSAN X the SKY is perched from the 98th to the 100th floors of the 411.6-meters high

laeundae LCT The Sharp Landmark Tower, offering a panoramic ocean view of Busan. Busar

usan Green Railway is a must-visit in Busan, where one can enjoy beautiful sunsets.

Busan Songdo Yonggung Suspension Bridge & Beach

the sea. At night, the bridge lights up, resembling will-o'-the-wisps floating on the sea.

Songdo Beach was the first public beach to open in Korea in 1913. It is close to other attractions

like Songdo Cloud Walk, Songdo Sea Cable Car, and Songdo Yonggung Suspension Bridge.

ingdo Yonggung Suspension Bridge connects Amnam Park with an uninhabited island across

e sea, Dongseom Island. It is a great place to take in the view of the coastal cliff formation and

een Railway, transformed from the former Donghae Nambu Line, is a 9.8-kilometers long

an walking trail along the coast. The Haeundae Beach Train also runs along the trail. The

thts of Yeoncheon. The 18-meter waterfall falls into a pool that is 30 meters wide and

spiration for a peaceful reunification of the Korean people. It is home to

Gyeonggi Anseong Farmland

♥181 Gwangmyeong-ro, Gwacheon-si, Gyeonggi-do 🗣+82-2-509-6000

reonggi) Gwangmyeong Cave

ograms, performances, and regular exhibition

This is a former mining shaft that opened during the Japanese colonization i

12, yielding gold, silver, bronze, and zinc until its closure in 1972. It is 7.8

this area in 2011 and created a "Miracle of an Abandoned Mine." Today, it is a

cave theme park hosting nearly a million visitors each year, offering experience

♥142 Gahak-ro 85beon-gil, Gwangmyeong-si, Gyeonggi-do ♥+82-70-4277-8902

As the largest agro-livestock theme park in Korea, Anseong Farmland allows visitors

a livestock show, theme zones, horseback riding, kart racing, and an amusemen

park. The theme park's landscape features rye in spring, sunflowers and lavender in

summer, and cosmos flowers in fall. It is easily accessible from the Seoul metropolita

♥28 Daesindu-gil Gongdo-eup, Anseong-si, Gyeonggi-do 🗘+82-31-8053-7979

rea since it is only 10 minutes by car from Anseong IC on the Gyeongbu Expressway

This was the first private art village to be established in Korea, designed by

a collective of 380 artists who gathered here in the 1990s. Today, it hosts

as well as restaurants, cafes, and art shops for visitors. Its popularity comes

from its quirky and beautiful architecture, its unique atmosphere, and a large

♥82-105 Heyrimaeul-gil Tanhyeon-myeon, Paju-si, Gyeonggi-do 🗘+82-31-946-8551

iseums, galleries, small theaters, workshops, and other working spaces,

to see and feed various domestic animals close at hand. Visitors can also enjoy

neters long, and 275 meters in depth. The city of Gwangmyeong purchased

♥Areas around Sinpo-dong, Gaehang-dong in Jung-gu, Incheon ♥+82-32-760-6477 Incheon Goryeo City Wall Tour (Ganghwa Old Town Story Walk)

This walking tour allows one to get a glimpse into Ganghwado Island's history, industries, and religion. There are several historical sites: Goryeo Palace Site, the only one of its kind aining; Oegyujanggak Royal Library, which was restored after being burned down by foreign invasion in the modern era; and Ganghwa Anglican Church, the oldest traditional Korean house-style cathedral in Korea. Traces of the textile industry can be found at the Sochang Experience Center, Donggwangjikmul textile factory site, and Joyang Bangjik Café.

PAreas around Gwancheong-ri, Sinmun-ri, Namsan-ri in Canada, and Joyang Bangjik Café. 🗣 Areas around Gwancheong-ri, Sinmun-ri, Namsan-ri in Ganghwa-eup, Ganghwa-gun, Incheon 🗘 +82-32-930-3562



Seoul COEX (Starfield)

many literature-themed cultural events.

Incheon Baengnyeongdo Island & Daecheongdo Island Baengnyeongdo and Daecheongdo Islands are two beautiful islands located in

he northernmost area of the West Sea, where oddly shaped rocks and clean eters create magnificent views. Popular tourist destinations are Dumujin Point opungbaji Cliff; Nongyeo Beach; Kongdol Beach; Sand Beach (Natural Air Field) t Sagot Cape; and Simcheonggak Pavilion overlooking Indangsu and Yeonbongbawi ck which appeared in the ancient Korean novel Simcheongjeon. The islands are surrounded by clear waters, making them ideal fishing spots. ongdo Island ♥Baengnyeong-myeon, Ongjin-gun, Incheon ♥+82-32-899-3510

Daecheongdo Island ♥Daecheong-myeon, Ongjin-gun, Incheon ६+82-32-899-3610

Incheon Songdo Central Park

Songdo Central Park looks quite exotic thanks to Korea's first seawater canal and green spaces that are surrounded by high-rise buildings. The Trail Garden, the errace Garden, and the *hanok* village line the artificial water canal. One can sail along the artificial canal in a water taxi, canoe, or boat. In addition, an observatory in the IFEZ Promotion Center offers an expansive view of Songdo Central Park, Incheondaegyo Bridge, and the Songdo International Business District. ♥160 Convensia-daero, Yeonsu-gu, Incheon ♦+82-32-456-2860



edge technology and knowledge of that time, is considered the pinnacle of Corean fortress construction. Suwon Hwaseong Fortress was designated as a listoric Site in 1963, and was inscribed as a UNESCO World Heritage in 1997, he Construction Records of Hwaseong Fortress, which documents the entire nstruction process of the fortress, made the restoration of Suwon Hwaseons rtress possible, and it was also inscribed as a UNESCO's Memory of the World 71-2 Jangan-dong, Paldal-gu, Suwon-si, Gyeonggi-do ♦+82-31-228-4672

Gyeonggi Korean Folk Village This theme park presents the traditional lifestyle and culture of

Korea, in a Joseon-era village formed with restored or relocated houses from throughout Korea. It is made up of a local government office, educational buildings, traditional medicine shop, Buddhist souvenir shop and permanent exhibition spaces.



and animals in Zootopia to Lost Valley, the largest ecological safari in Korea; and Plantopia, a garden of nature. It also hosts seasonal events like Cherry ssom Festival, Tulio Festival, Rose Festival, Summer Holiday, and Halloween sometimes with flowers, sometimes with music, but always with fun. ♥199 Everland-ro Pogok-eup, Cheoin-gu, Yongin-si, Gyeonggi-do ♥+82-31-320-5000

uk Archaeological Site in Wanggung-ri hen cherry blossoms bloom, this archaeological site becomes crowded with

people taking photos in front of the Five-story Stone Pagoda in Wanggung-ri, a ional treasure. The Baekje Royal Palace Museum, next to the pagoda, consists o e themed exhibition halls to help visitors easily understand the archeological site. he museum holds various events including a night tour of the cultural properties, moonlight performance, flying wish lanterns, and a starry-night camp ♥666 Gungseong-ro Wanggung-myeon, Iksan-si, Jeollabuk-do 😂+82-63-859-5875

nbuk Bandi Land & Taekwondowon Bandi Land is an ideal place for a year-round ecological experience. It has the largest

ect museum in Korea; a freshwater fish aquarium where otters live; an insect museum with a VR zone; an astronomical science museum where one can observe constellations. throughout the year; an eco-friendly playground; a padding pool; and a sledding slope. Taekwondowon offers everything related to taekwondo, including internation competitions, experience programs, training, education, and research. Bandi Land 91324 Museol-ro Seolcheon-myeon, Muju-gun, Jeollabuk-do 🐫+82-63-324-1155

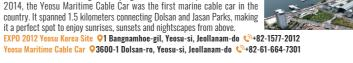


mam Modern History and Culture Space & Mokno Marine Cable Car e Modern History and Culture Snace in Mokno shows the region's modern histor cluding Japanese colonialism and national liberation, making it an ideal spot to

arn about modern history. Mokpo Marine Cable Car provides visitors with the agnificent views of Yudalsan Mountain and the archipelago during the 40-minute round-trip ride, which is 3.23 kilometers in length and 155 meters in height. ce Q11 Daeui-dong 2(i)-ga, Mokpo-si, Jeollanam-do 🗘+82-61-242-0340 ır ♀240 Haeyangdaehak-ro, Mokpo-si, Jeollanam-do 📞+82-61-244-2600

nnam EXPO 2012 Yeosu Korea Site & Yeosu Maritime Cable Car

EXPO 2012 Yeosu Korea was the first expo held in the coastal area of Korea. Today, the exhibition site has transformed into a popular marine leisure and tourist destination, offering various programs and events. Opened in December



am Suncheonman Wetland & Suncheonman National Garden cheonman Wetland is one of the world's top five coastal wetlands and is registered s a UNESCO World Heritage site. Home to a variety of wetland creatures, including ndangered species, the wetland boasts a beautiful landscape of vast tidal flats and reed Suncheonman National Garden is the first national garden in Korea and is beautifully

ecorated with various gardens, including 13 world traditional gardens, 16 themed gardens,

and 32 International Outdoor Gardens. and 🗣513-25 Suncheonman-gil, Suncheon-si, Jeollanam-do 🗘+82-61-749-3114 nn National Garden 947 Gukgajeongwon1ho-gil, Suncheon-si, Jeollanam-do 💝+82-61-749-3114

This bamboo garden has eight walking trails that wind through the refreshing atmosphere of the bamboo forest. Restored literary buildings like Songgangjeon and Myeonangjeong Pavilions testify to Damyang's history as a center of gasa poetr culture in Joseon period. There is also a *jukro* tea room, made with green tea grown from

nam Seomjingang Train Village in Gokseong

♥232 Gichamaeul-ro Ogok-myeon, Gokseong-gun, Jeollanam-do ♦ +82-61-360-8443

Geomjingang Train Village is a train-themed park developed from the former

Gokseong Station and the discontinued Jeolla Line. The village is home to

Playground, where visitors can learn and experience railway history and culture; an also ride the call. Visitors can also ride the call.

animal farm; a VR zone; and a media art exhibition hall. Visitors can also ride the railbike or the steam locomotive.



emple was the filming site of the Korean drama "Extraordinary Attorney Woo."

🗣 209 Nogodan-ro Gwangui-myeon, Gurye-gun, Jeollanam-do 📞 +82-61-781-4800

and goes all the way to the vicinity of Cheoneunsagyegok Valley. The trail is an ideal place to enjoy the fresh forest air and wonderful views of Cheoneunje Reservoir. Cheoneunsa

Jung-gu, Busan 🗬+82-51-600-4000

Gwangalli Beach boasts a beautiful view of Gwangandaegyo Bridge and is the

ideal spot to ride the SUP (Stand Up Paddleboard) thanks to its calm waves. The Gwangalli M Drone Light Show, the only regular drone show in Korea, is held every Saturday. A variety of events are held here – the Gwangalli Eobang Festival, a folk cultural festival with a fishing village theme; a Car-free Culture Street that opens its roads to citizens; and the Busan Fireworks Festival, the largest festival in Busan. ♥219 Gwanganhaebyeon-ro, Suyeong-gu, Busan 🗣+82-51-610-4848

Busan OSIRIA Tourist Complex

OSIRIA Tourist Complex has accommodations, leisure facilities, a shopping center, and a theme park. It houses the Busan National Science Museum, a golf course, Ananti Cove, Hilton Hotel, IKEA, Skyline Luge, and Lotte Premium Outlet. In particular, Ananti Cove has become popular for its infinity pool offering exotic ocean views and their state-of-the-art convenience facilities. In addition, the opening of Lotte World Adventure in 2022 added to the vitality of the complex. • Areas around Sirang-ri, Daebyeon-ri in Gijang-eup, Gijang-gun, Busan • +82-51-810-1277



Gangwon-do

Gangwon Nami Island This resort is known for its beautiful scenery across the four seasons. To many visitors both domestic and international, the island is best known for ts appearance in the popular TV show Winter Sonata. The main draw of Nami Island is its forest trails, ranging from ginkgo to nut pine, birch, reed, and its most famous sight, Metasequoia Road. Other attractions include the Picture Book Library, The Song Museum, as well as hotels and restaurants. ♥1 Namiseom-gil Namsan-myeon, Chuncheon-si, Gangwon-do 😂+82-31-580-8114



Gangwon Chuncheon Samaksan Mountain **Lake Cable Car**

This 3.61-kilometer cable car, the longest in Korea, crosses Uiamho Lake to

onnect Samcheon-dong and Samaksan Mountain. The lower station of the cable car has a convenience facility where passengers can rest while overlooking the lake. The other station on the mountain offers a panoramic view of downtown Chuncheon. The cable car's crystal cabins with transparent floors are quite popular. Passengers can enjoy different views depending on the time and season. ♥245 Sports town-gil, Chuncheon-si, Gangwon-do ♥+82-33-250-5403

Gangwon Ganhyeon Tourist Area(Sogeumsan Grand Valley) The Ganhveon Tourist Area boasts superb natural landscapes thanks to the

Seomgang River, the white sandy beaches, and the oddly shaped rocks and liffs of Samsancheon Valley. One can take a 2-hour course that travels to Sogeumsan Suspension Bridge and Sogeum Jando Trail along the cliff of Sogeumsan Mountain; a sky tower overlooking the Ganhyeon Tourist Area; nd Ulleongdari Bridge, a suspension pedestrian bridge. At night there is the peautiful Night of Light Show, featuring splendid lights and a musical fountain. ♥12 Sogeumsan-gil Jijeong-myeon, Wonju-si, Gangwon-do ♥+82-33-749-4860



Museum SAN, designed by the master architect Tadao Ando, is located in the '5-meter-high mountain . It consists of the Flower Garden. Water Garden. Stone

Sarden, and a permanent exhibition of the works of James Turrell. The name SAN ibolizes the museum's pursuit of harmony between Space, Art, and Nature. ♥260 Oak valley 2-gil Jijeong-myeon, Wonju-si, Gangwon-do ♥+82-33-730-9000 Gangwon Gangneung Coffee Street This is one of the most famous places in Anmok Beach—a seaside

Gangwon Museum SAN







Gangwon Dojjaebigol Sky Valley & **Haerang Observatory**

ijaebigol Sky Valley is known for its splendid nightscape and unique cilities, such as the Sky Walk (59 meters above sea level), the Giant Slide, and the Sky Cycle, Haerang Observatory, a pedestrian bridge on the sea, is shaped like a dokkaebi (traditional Korean goblin) bat. It is a romantic spot to listen to the ocean waves and smell the sea breeze while enioving the nice ocean view facing Mukho Port ♥13-48 Mukhojin-dong, Donghae-si, Gangwon-do ♥+82-33-534-6955, 530-2232

Gangwon Mureunggyegok Valley

Mureunggyegok Valley is a historical tourist site spanning approximately 4 kilometers from Hoamso Pond to Yongchupokpo Falls. The valley has the nickname *mureung* dowon, meaning a beautiful place where Taoist hermits live. Poems written by various enowned Korean poets are carved into the 5,000 m² Mureungbanseok Rock. Visitors can enjoy beautiful cherry blossoms in spring, and autumn leaves in fall. ♥538 Samhwa-ro, Donghae-si, Gangwon-do ♥+82-33-539-3700



Gangwon Daegwallyeong

aegwallyeong is such a beautiful plateau that Koreans have said even clouds rest here. The area was the main venue for the PyeongChang 2018 Winter Olympics. One can enjoy exotic views of the wide green plains with gigantic windmills in summer and beautiful snowscapes in winter. The area is home to large-scale resorts, such as Yongpyong Resort and Alpensia Resort, making i popular location throughout the year. O Daegwallyeong-myeon, Pyeongchang-gun, Gangwon-do 🗘+82-33-330-2799



Daegu Seomun Market & Dongseong-ro Street

omun Market has been one of three major traditional markets in Korea. It also is a esentative market of Daegu, selling various textile items and foods. Dongseong-ro Street is the largest shopping street ideal for shopping, dining, and finding accommodations Also, with a convenient transportation system, the area has become the city's commercial center and the hottest tourist attraction with a cultural and tourism infrastructure eomun Market ♀50 Dalseong-ro, Jung-gu, Daegu ♀+82-53-256-6341 Dongseong-ro Street ♀28 Dongseong-ro, Jung-gu, Daegu ६+82-53-252-2696

Daegu Apsan Park

Apsan Park is the largest natural park in Daegu covering an area of 16,800,000 m². It consists of a cable car, an observatory, and convenience facilities. Aside from the superb /scapes, Apsan Observatory has become popular among tourists as it has a moon rabbit statue engraved with wishes. Apsan Sunset Observatory, Apsan Sky Love Bridge, and Apsan Gosangol Dinosaur Park



Daegu Suseongmot Lake

As one of the 12 Sights of Daegu, Suseongmot Lake has been a popular tourist destination. In spring, cherry blossoms around the lake create a spectacular view. In winter, there are various events, including the Suseong Light Art Festival. At night, a laser music fountain show creates a beautiful nightscape. Nearby, Suseongmot Cafe Street and Deurangil Food Town are recommended gourmet tour destinations to taste the top 10

Ulsan Taehwagang National Garden

Taehwagang National Garden (the second national garden in Korea) is a representative tourist destination in Ulsan, with more than 20 themed gardens and a 4-kilometer-long Simni Bamboo Grove. Various events, including seasonal festivals, the Taehwa River here throughout the year. A work by Piet Oudolf (the master of natural gardens) can be found in the garden of first in Asia.



view is comparable to the Alps in Europe. It is a significant part of the Baekdudaegan Mountain Range's Nakdong Ridge, and the greatest mountain tourism destination in southeastern Korea. It is most famous for its spring royal azalea, summer valley, fall silver grass, and winter snow flowers, out other attractions include mountain sports like mountain climbing, MTB, and paragliding. ♥103-8 Alpeuseuoncheon 5-gil Sangbuk-myeon, Ulju-gun, Ulsan 🗣+82-52-204-2934

Ulsan Daewangam Park This beautiful park with approximately 15,000 pine trees is one of the 12 Sights

of Ulsan. There is a coastal trail extending to Sculdo Island, offering an expansive ocean view with oddly shaped rocks. A 303-meter-long suspension bridge, which opened in 2021, has become a popular spot in Ulsan. Walking on the suspension bridge, which has no intermediate support, will give visitors a thrilling experience.

95 Deungdae-ro, Dong-gu, Ulsan +82-52-233-7716 **Ulsan** Jangsaengpo Whale Culture Zone



The Jangsaengpo Whale Culture Zone has various things to see and enjoy. The Jangsaengpo Whale Culture Village was reproduced from an old village in the area. The Jangsaengpo Whal

Museum has the skeleton of a life-sized whale. The Jangsaengpo Whale Life Experience Center has a whale aquarium and a 4D zone. The Whale-watching Ferry allows passengers to ee dolphins in the sea. In addition, the Ulsan Whale Festival is held here each year. ♀244 Jangsaengpogorae-ro, Nam-gu, Ulsan ♦+82-52-256-6301 Gyeongbuk Space Walk

longgung Palace and Wolji Pond boasting beautiful sceneries throughout the year, particularly at night.

ungwon Ancient Tombs, Donggung Palace, and Wolji Pond, as well as Cheomseongdae Observatory



walking in space. It has attracted much attention as the first and the largest walkon structure consisting of a 333 meter track and 717 steps. Visitors can enjoy the eautiful panoramic view of Pohang, the splendid nightscape of steelworks, an the picturesque sunrise and sunset views of Yeongilman Bay. Make sure to check admission availabilities in advance because the facility is closed in case of heavy winds or rain. San8 Duho-dong, Buk-gu, Pohang-si, Gyeongsangbuk-do +82-54-270-5180



were designated as UNESCO World Heritage sites in 2000.

ngwon Ancient Tombs ♥Areas around 31-1 Hwangnam-dong, Gyeongju-si, Gyeongsangbuk-do 🗘+82-54-779-8585 Donggung Palace and Wolji Pond ♥102 Wonhwa-ro, Gyeongju-si, Gyeongsangbuk-do ♥+82-54-779-8585 ngdae Observatory ♥839-1 Inwang-dong, Gyeongju-si, Gyeongsangbuk-do ♥+82-54-779-8585 Hwangnidan Street ♀1080 Poseok-ro, Gyeongju-si, Gyeongsangbuk-do ६ +82-54-779-8585

Gangwon Hantangang River UNESCO Global Geopark

This is the first geopark in Korea created around a river. There are diverse geographical features such as columnar joints and basalt cliffs formed by a ver flowing along the traces of lava flow from a volcanic eruption 120,000 to 540,000 years ago. In July 2020, an area of 1.165,61 m², spanning Cheorwon in Gangwon-do and Pocheon and Yeoncheon in Gveonggi-do, was designated as a JNESCO Global Geopark, with 26 geosites, including Goseokjeong Pavilion and

Chungcheong-do

Situated between the Daejeon Government Complex and the Expo

Science Park, Hanbat Arboretum is the largest artificial arboretum in Korea. It includes the Rose of Sharon Garden, the Wildflower

arden, the Shrubs Garden and more, where various plant species are

a first of its kind in Korea. Hanbat Arboretum has gained popularity as

Chungbuk Jungangtap Park & Tangeumho Rainbow Road

🍳 6 Tapjeongan-gil Jungangtap-myeon, Chungju-si, Chungcheongbuk-do 📞+82-43-850-6722

♥166 Munhwajae-gil Cheongpung-myeon, Jecheon-si, Chungcheongbuk-do ♥+82-43-643-7301

Chungbuk Beopiusa Temple in Songnisan Mountain

& Songnisan Theme Park

Beopjusa Temple, registered as a UNESCO World Heritage site in 2018, is

a treasure trove of national treasures, and local tangible cultural assets. Songnisan Theme Park is a nature-friendly recreational tourism complex with

accommodations and leisure facilities, such as a zip line, a monorail, and the

Gyeongbuk Bulguksa Temple & Seokguram Grotto

Bulguksa Temple in Gyeongiu is a representative tourist destination registered as a UNESCO World Heritage site for the first time in Korea in 1995. Symbolizing

the Buddha's palace, or the ideal Buddhist land in harmony and balance, Bulguksa

Temple shows the essence of the Unified Silla culture created by science and

aesthetics. Seokguram Grotto looks like a cave as the natural stone dome is covered

Gyeongbuk Mungyeong Dansan Tourist Monorail

Gveongbuk Jukhveon Coast Sky Rail

Gyeongnam Gimhae Gava Theme Park

Gimhae Gaya Theme Park is a cultural complex where visitors can learn about Gaya

culture and join experience programs. Popular attractions include Exciting Cycle

where visitors can ride a hicycle at 22 meters above ground: Double Extreme with

2 mission towers; Painters Gaya Kingdom, a non-verbal drawing performance

featuring a story about the Gaya Kingdom; and Gaya Palace, where visitors can

vividly experience the ancient kingdom's history through an AR program.

♥161 Gaya thema-gil, Gimhae-si, Gyeongsangnam-do ♥+82-55-340-7900

Mungyeong Dansan Tourist Monorail runs through a 1.8 kilometer hill section on the northern side

of Dansan Mountain (956 meters) at an average slope of 22 degrees and a maximum slope of 42

degrees. The glass windows on all four sides of the cabin offer magnificent views of Baekdudaegai

Mountain Range, including Joryeongsan and the Juheulsan Mountains, At the upper station, there is

a paragliding site, a rest area, a swing, and a photo zone with a crescent moon-shaped statue.

♥106 Hwalgongiang-gil Mungyeong-eup. Mungyeong-si, Gyeongsangbuk-do ♥+82-54-572-7273

🥞 🛮 Gyeongbuk 🕽 Juwangsan Mountain & Jusanji Reservoir

Juwangsan Mountain boasts superb sceneries thanks to its beautiful peaks and oddly shaped

an Mountain 👂169-7 Gongwon-gil Juwangsan-myeon, Cheongsong-gun, Gyeongsangbuk-do 📞+82-54-870-5300

Gyeongbuk Ulleungdo and Dokdo Islands

The center of Ulleungdo Island is occupied by Seonginbong Peak (986.7 meters), and

Nari Basin to the north. Between the two lies a virgin forest and forest trails. It is a

climbing in fall, and extreme sports in winter. It takes about 1 hr 30 min to reach

Ookdo Island from Ulleungdo Island by sea, and the island can be seen from Ulleungdo

sland on a clear day. The two islands were designated as National Geoparks in 2012

♥66 Dodong 2-gil Ulleung-eup, Ulleung-gun, Gyeongsangbuk-do ♥+82-54-791-2191

good place to enjoy trekking in spring, water sports in summer, camping and rock

Jusanji Reservoir ♥73 Jusanji-ri, Juwangsan-myeon, Cheongsong-gun, Gyeongsangbuk-do ६०+82-54-870-5300

This monorail, which is 11 meters above sea level, runs on a 2.4 kilometer section between Jukbyeonhang Port and Hujeong Beach at 5 km/h. Passengers can see the sea of Uljin, oddly shaped rocks, and columnar joints through the glass windows of the monorail.

9235-12 Jukbyeonjungang-ro Jukbyeon-myeon, Uljin-gun, Gyeongsangbuk-do ©+82-54-783-8881

Buddhist temples, including Daejeonsa Temple, Baengnyeonam Hermitage, and Juwangam

lermitage. Jusanji Reservoir was developed in 1720 to provide water for agricultural use. Re

eaf willows and weeping willows in the reservoir add to the beautiful and fantastic ambiance.

Unified Silla Dynasty. • 385 Bulguk-ro, Gyeongju-si, Gyeongsangbuk-do • +82-54-779-8585

Jungangtap Park is the first outdoor sculpture park in Chungcheongbuk-

do. It is home to the Chungju Museum; a musical fountain; the Seven-

story Stone Pagoda of Tappyeong-ri; and the Tangeumho Rainbow Road. The road is actually a 1.4 kilometers-long bridge along Tangeumho

Lake, surrounded by nature, and has become a romantic night spot with

beautiful lights. It also is a well-known filming site for Korean dramas,

such as "Crash Landing on You" and "Vincenzo.

Songnisan Forest Village.

displayed. The arboretum also has the Tropical Garden with mangroves

it is a place where visitors can experience and learn about nature.

♥169 Dunsan-daero, Seo-gu, Daejeon 😂+82-42-270-8452

Daejeon Hanbat Arboretum

Gangwon Wondae-ri Birch Forest

The birch tree is known for its unique sound when its bark is burnt, which

also inspired its Korean name. It thrives in cold regions, such as Baekdusan

form a scenery that is quite rare in Korea. The forest itself is located about 3.2

nging from 30 minutes to 1 hour 50 minutes in expected duration.

♥763-4 Wondae-ri, Inje-eup, Inje-gun, Gangwon-do ♥+82-33-463-0044

ong Sejong National Arboretum

cology; and the Bonsai Garden full of artistic bonsai trees.

ingbuk Cheongpung Cable Car

Cheongpung Cable Car opened in March 2019, connects Multae-ri to Bibongsan

ntain summit (531 meters) for a 2.3 kilometers-long ride with a view of

ongoungho Lake. The 9-minute ride offers a beautiful view of both the

nountain and the lake. From the summit of Bibongsan Mountain, visitors can see

Noraksan and Juheulsan Mountains to the south, Jakseongsan and Geumsusan

Mountains to the north, and ridges of Sobaeksan Mountain to the east.

pjusa Temple 🗣 Area around 405 Beopjusa-ro Songnisan-myeon, Boeun-gun, Chungcheongbuk-do 📞 +82-43-540-3392

Songnisan Theme Park ♥596, Songnisan-ro Songnisan-myeon, Boeun-gun, Chungcheongbuk-do ♦+82-43-540-3392

with soil on top. It is a rare masterpiece created by the profound Buddhist culture, science, and artistic spirit of the

buk Sosuseowon Confucian Academy

As the first Confucian academy in Korea designated as a UNESCO World Heritage site in 2019.

Sosuseowon Confucian Academy was the first to receive a royal charter as a private Confucian

academy. As a major tourist destination in Yeongju, a city known for Confucian scholars, the

academy offers a glimpse into the lives of Confucian scholars. The academy looks somewhat

different from other academies as the pine forest in the academy adds to the cozy atmosphere.

Naejuk-ri, Sunheung-myeon, Yeongju-si, Gyeongsangbuk-do 🗘+82-54-639-5852

ejong National Arboretum is the first urban national arboretum in Korea

with the size of approximately 90 soccer fields. There is much to see

nere including the Four-season Greenhouse, the largest glass greenhouse

n Korea; the Traditional Korean Garden inspired by the ancient gardening

actices and culture; the Aquatic Plant Garden created alongside a

shwater waterway made for an ideal destination to observe wetland

kilometers into the mountain from the parking lot, and has a number of trails

untain and Gaema Plateau. These "nobles of the forest" come together to



Dodamsambong Peaks are the most renowned scenic spots in Danyang. Jeong Do jeon, a founding contributor during the Joseon Dynasty, loved the site so much that he chose the pen name Sambong. Toegye Yi Hwang, a well-known scholar from the Joseon Era, wrote a Chinese poem praising the beauty of the peaks. The peaks standing above the Namhangang River in the misty dawn look so mysterious that they have become a popular photo spot sought after by photographers from across the country.

♥644 Sambong-ro Maepo-eup, Danyang-gun, Chungcheongbuk-do ♥+82-43-422-3037

Chungbuk Mancheonha Skywalk & Danyanggang Jando Trail This observation deck is located 120-meters above Manhakcheon Peak (340 meters). It overlooks a cliff approximately 80-90 meters above the Namhangang River, and visitors might feel as if they are walking on air. There are plenty of extreme sports activities on-site such as zip wire, alpine coasters,



and slides. Visitors can also walk on the Danyanggang Jando Trail, along the rock walls of the mountain, for a thrilling trekking experience. Area around 94 Aegok-ri, Jeokseong-myeon, Danyang-gun, Chungcheongbuk-do 🗘+82-43-423-8821

ungnam Sudeoksa Temple Sudeoksa Temple is a one-thousand-year-old Buddhist temple founded in the

buk Dodamsambong Peaks

where painter Goam Lee Ung-no created various paintings, and Seon Art Museum, the first Buddhist art museum in Korea.

Chungnam Daecheon Beach

This is the largest beach on the west coast of Korea, developed as a resort since the 1930s. Its sand beach is made up of powdered seashell, which washes off quickly and doesn't stick to one's hody. The average depth of the heach is 1.5. meters, and its gentle slope makes it ideal for families with children. It is the First Sight of Nine Sights of Boryeong, and it serves as the host of numerous festivals and events, including the famous Boryeong Mud Festival. ♥7 Haesuyokjang 4-gil, Boryeong-si, Chungcheongnam-do ♦+82-41-933-7051



Chungnam Anmyeondo Kkotji Beach

The name of the beach, Kkotji, comes from the beautiful field of beach roses along the shoreline. Its gentle slope and clear water make it a highly popular destination for summer vacation. The view of the sunset beyond the sea, with the silhouette of Halmi and Harabi Rocks on the horizon, is said to be the most beautiful scenery of Taean. 🮙 Seungeon-ri, Anmyeon-eup, Taean-gun, Chungcheongnam-do 📞 +82-41-670-2414









gsanseong Fortress, Tomb of King Muryeong and Royal Tombs) sanseong Fortress, a natural fortress built on a mountain, was the major royal lace site during the Ungjin Baekje Era. It was first built as an earthen fortress, bu s later reconstructed into a stone fortress during the Joseon Era. The Tomb of King

n narticular, the tombs of King Muryeong and the queen consort are the only tombs of ne Three Kingdoms Period in ancient Korea of which the owners are known. Discovered intact, the tombs greatly influenced archeological and historical research.

Gongsanseong Fortress ♥280 Ungjin-ro, Gongju-si, Chungcheongnam-do ♦+82-41-856-7700 Tomb of King Muryeong and Royal Tombs 935 Wangneung-ro. Gongiu-si. Chungcheongnam-do \$\circ\$+82-41-856-7700

Built as a military headquarters in the early Joseon Dynasty, the Haemieups Walled Town is the best-preserved fortress built on even ground during the era. Admiral Yi Sun-sin worked here as a military officer in 1579. In addition, Catholics were persecuted here during the late Joseon Dynasty, leading to Pope Francis visit in August, 2014. The Seosan Haemieupseong Festival, held around October every year, will make visitors feel as if they have traveled back to the Joseon Dynasty. ♥143 Nammun 2-ro Haemi-myeon, Seosan-si, Chungcheongnam-do ♥+82-41-688



eongnam Yeojwacheon Stream (Cherry Blossoms) ojwacheon Stream is a popular cherry blossom spot in Jinhae, a city known for ry blossoms. In April, the cherry blossom trees lining the stream look like a flowe innel. The wooden deck along the stream is crowded with people from all across ne country. In particular, the Romance Bridge, a filming site for the Korean drama

Gyeongnam Geochang Anti-Aging Healing Land Geochang Anti-Aging Healing Land is a healing space at the foot of Udusan Mountain (1,046 meters above sea level). It is a "one-stop" healing spot with a forest path full of phytoncide, a native botanical garden next to Gyeonampokpo Falls, and accommodation



flowers and silver grass waiting for them at Hwangmaesan Auto Campground. From April to October, the park also offers a great view of the night sky. It was designated as a county park in 1983.

♥331 Hwangmaesangongwon-gil Gahoe-myeon, Hapcheon-gun, Gyeongsangnam-do 🗣+82-55-930-4753 Gyeongnam Jinjuseong Fortress Jinjuseong Fortress is where the history and culture of Jinju are kept alive. Chokse



Jeju-do

derwater explosion about 5,000 years ago. It has a bowl-shaped crater as well as various internal ructures along the coastal cliffs, making it a UNESCO World Heritage site and a Global Geopark. Also, the tuff cone is the best sunrise spot on leiu Island, and visitors can see the sun rising above the horizon of the blue ocean. Q284-12 Ilchul-ro Seongsan-eup, Seogwipo-si, Jeju-do 🗘+82-64-783-0959

mountain in South Korea. Home to over 1,800 alpine plant species, the mountain wa designated as a UNESCO Biosphere Reserve, World Heritage site, and Global Geopa because it has all the characteristics of the volcanic Jeju Island. There are seven climbing Crater Lake. **Q2070-61 1100-ro. Jeiu-si. Jeiu-do** \$\infty\$+82-64-713-9950



Jeiu Biiarim Forest As the world's oldest nut-bearing Torreva forest with approximately 3,000 trees. Bijarim Forest is

Jeju Jeju Stone Park

such as Jeju's mythology, stone, folklore, and culture. There are attractions such as Jeju

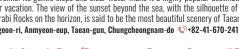


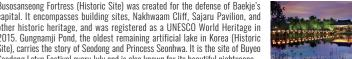
Baekie Era, In particular, Daeungieon Hall built during the Gorveo Dynasty is the oldest wooden building that currently exists in Korea, holding crucial historical and

cultural values. Inside the temple area, one can find Sudeok Inn, a historical site

♥79 Sudeoksaan-gil Deoksan-myeon, Yesan-gun, Chungcheongnam-do 📞+82-41-330-7700











Chungnam Haemieupseong Walled Town in Seosan



mance (2002)," is a popular photo spot at all times 🎙 Area around Yeojwacheon-ro, Jinhae-gu, Changwon-si, Gyeongsangnam-do



and plains in great condition. From royal azaleas in spring to summer plains, silver grass in fall, and snow-covered winter, the park impresses with a beautiful view of nature. Campers will find a choir of





Teiu Hallasan National Park Hallasan Mountain is at the southernmost tip of the Korean Peninsula and is the highest



DPIRANG in Tongyeong is a digital theme park created in the Nammangsan Sculpture Park, east of Gangguan Port in Tongveong. As the biggest and longest night-time outdoor facility

n Korea, DPIRANG consists of 15 themed zones along a 1.5 kilometer trail. These zones were created with a story, which visitors can enjoy along with the beautiful nightscape. ♥29 Nammanggongwon-gil, Tongyeong-si, Gyeongsangnam-do Ѷ+82-544-3303

Gyeongnam Danghangpo in Goseong Danghangpo was a battlefield where Admiral Yi Sun-sin was victorious on two accounts during the Japanese Invasion of Korea. The Danghangpo Tourist Area

gnam DPIRANG in Tongyeong

here includes Danghangpo Naval Battle Pavilion, Goseong Natural History Museum, and the Nature Art Park, Visitors can experience various marine leisure main venue for the Gyeongnam Goseong Dinosaur World Expo, the first natural history expo in Korea

Otto Boards and The Boards and The State Country and The State Country expo in Korea

history expo in Korea. 💜 1116 Danghangman-ro Hoehwa-myeon, Goseong-gun, Gyeongsangnam-do 🗘 +82-55-670-4505



Busosanseong Fortress (Historic Site) was created for the defense of Baekje's capital. It encompasses building sites, Nakhwaam Cliff, Saiaru Pavilion, and other historic heritage, and was registered as a UNESCO World Heritage in











off the cliffs into the Namgang River together. • 626 Namgang-ro, Jinju-si, Gyeongsangnam-do +82-55-749-5171

Jeju Seongsan Ilchulbong Tuff Cone Sennosan Uchulhono Tuff Cone is a 180 meter high tuff cone (a type of hydro-yolcano) created by an



The 437 kilometer trail consists of 27 courses connecting the island's villages, major tourist ttractions, and natural and cultural resources. One can enjoy the beautiful nature and culture of Jeju Island while walking in every nook and cranny. The Olle Pass App provides useful ormation about Jeju Island as well as the trail. • All over Jeju-do +82-64-762-2190

Udo Island ("ox island") was known as Soseom or Sweseom (also meaning "ox island") since 🚣 the old days because of its shape, which is said to resemble an ox lying down. It is the largest island in leiu's 63 subordinate islands. Being a volcanic island, it is blessed with fertile soil. gentle slopes, and abundant fishery. It also attracts nearly 2 million visitors each year, who



Jeju Stone Park is a comprehensive cultural and ecological park located within Gotjawal

Stone Museum, the Oback Jang-goon Gallery, and the Path to Legend. Visitors can also

in Jungsangan, a mid-mountain region on Jeju Island. The park features different themes,





